

Highway 99 Bus Rapid Transit Project

August 1, 2023 City of Vancouver Transportation & Mobility Commission Taylor Eidt, C-TRAN



« OUR COMMUNITY, OUR PROMISE »

Presentation Overview & Purpose

Overview

- Corridor Locally Preferred Alternative
- Early Corridor Design Overview
- Project Timeline

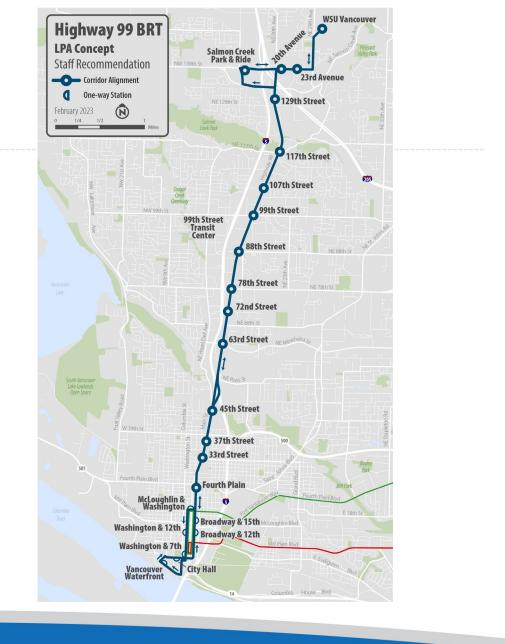
Purpose

 Collect feedback and update TMC on progress of Highway 99 BRT Project



Locally Preferred Alternative

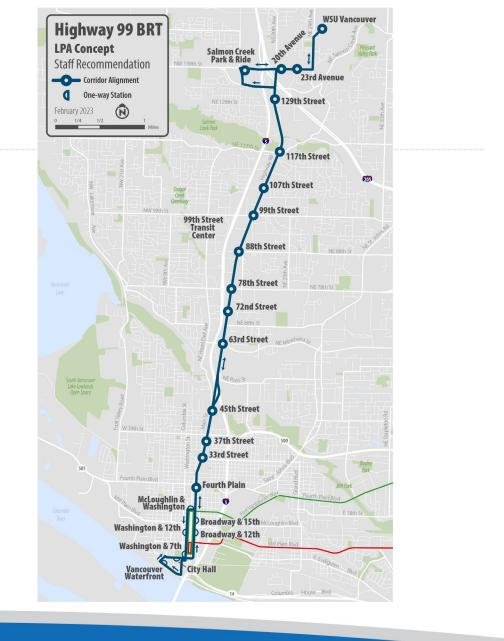
- Mode: Bus Rapid Transit
- Alignment: Highway 99/Main Street
- Length: 10 miles
- Southern Terminus: Vancouver Waterfront
- Northern Terminus: WSU Vancouver
- Stations: 33 new & 4 existing





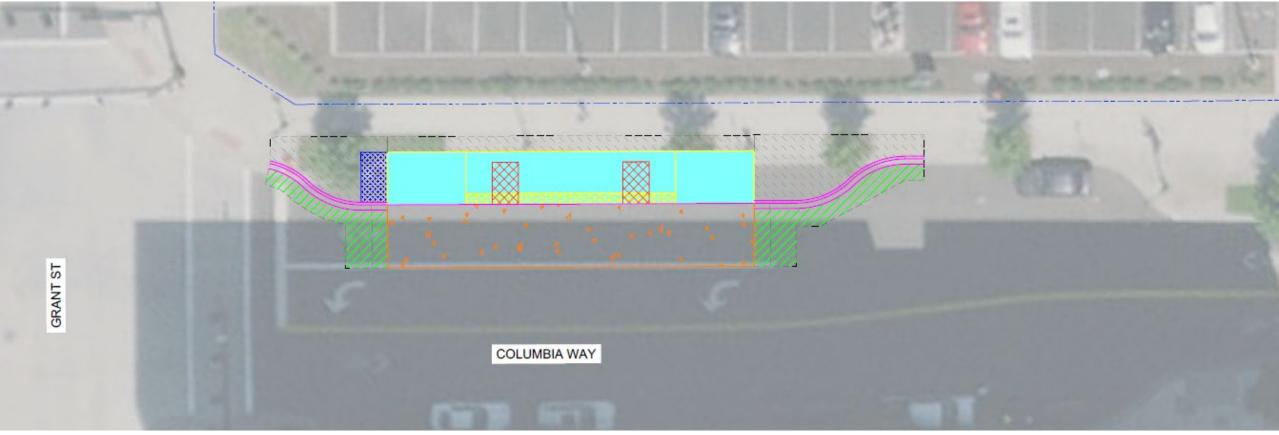
Design & Engineering

- Project is currently in early design phase
- Many project elements are likely to change or shift moving forward
- City of Vancouver stations plus select examples from Clark County
- Bike bypass station design





Waterfront (southern terminus)



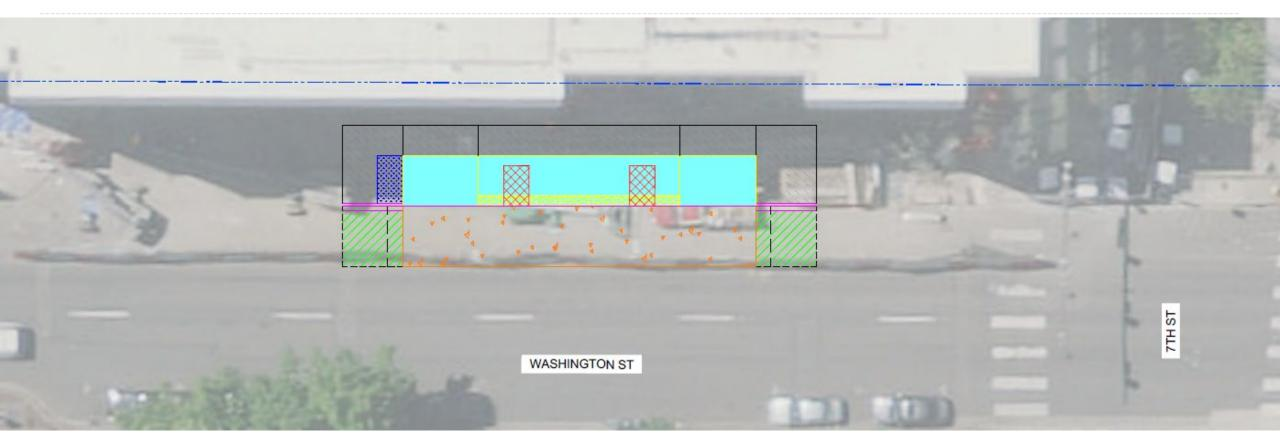


City Hall (northbound)





Washington & 7th Street (southbound)

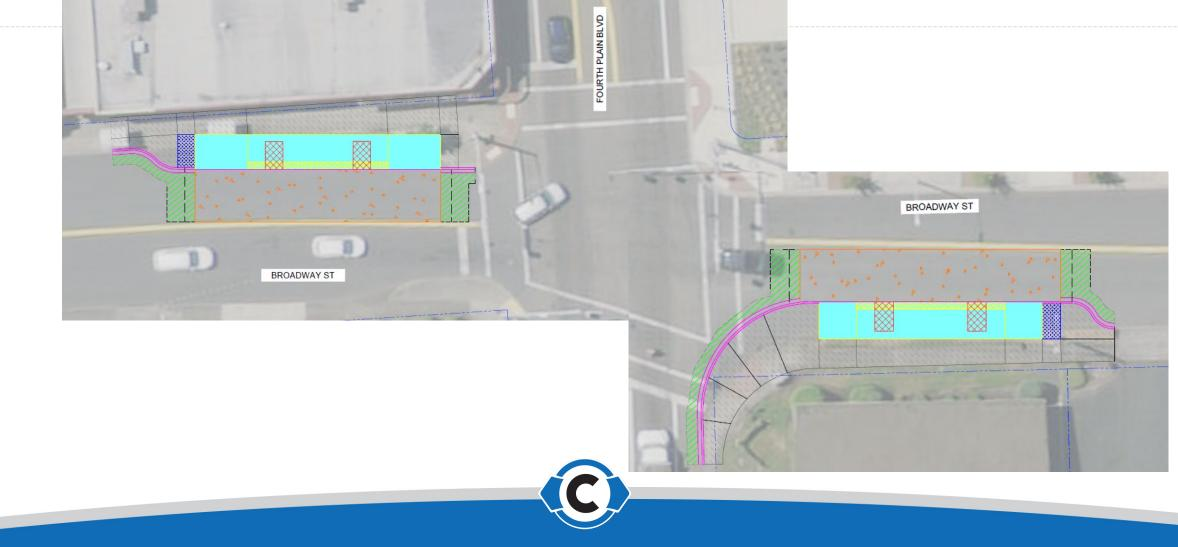


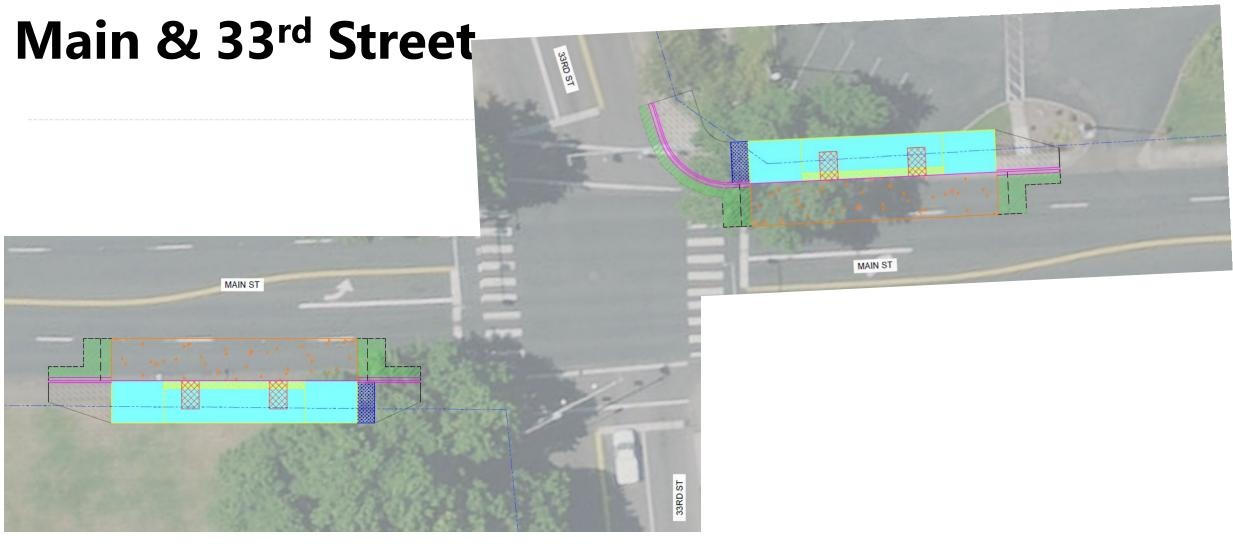


Washington & Broadway (existing stations)



Broadway & Fourth Plain







Main & 36th (southbound)/37th (northbound)



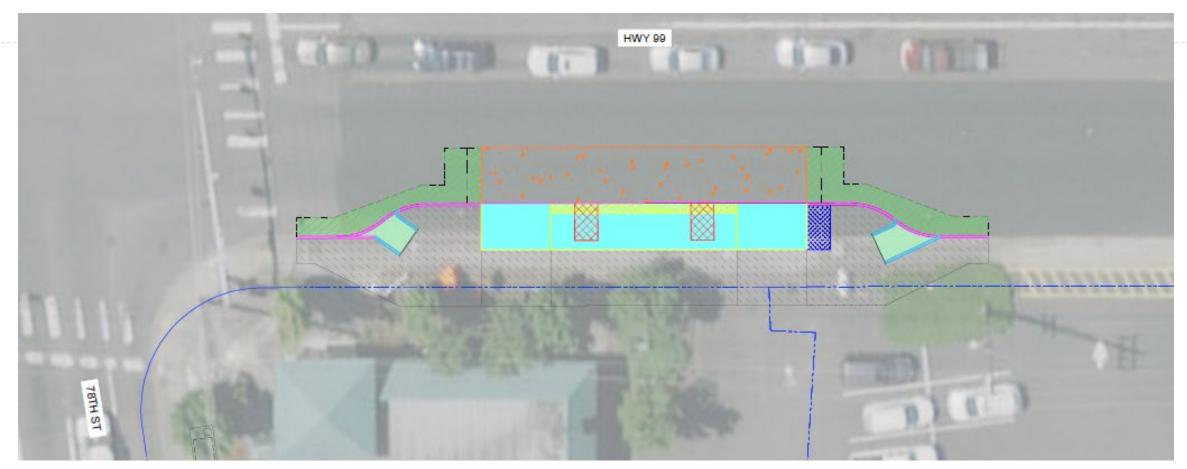




Main & 45th Street



Highway 99 & 78th Street (northbound)






Bike Bypass Station Design



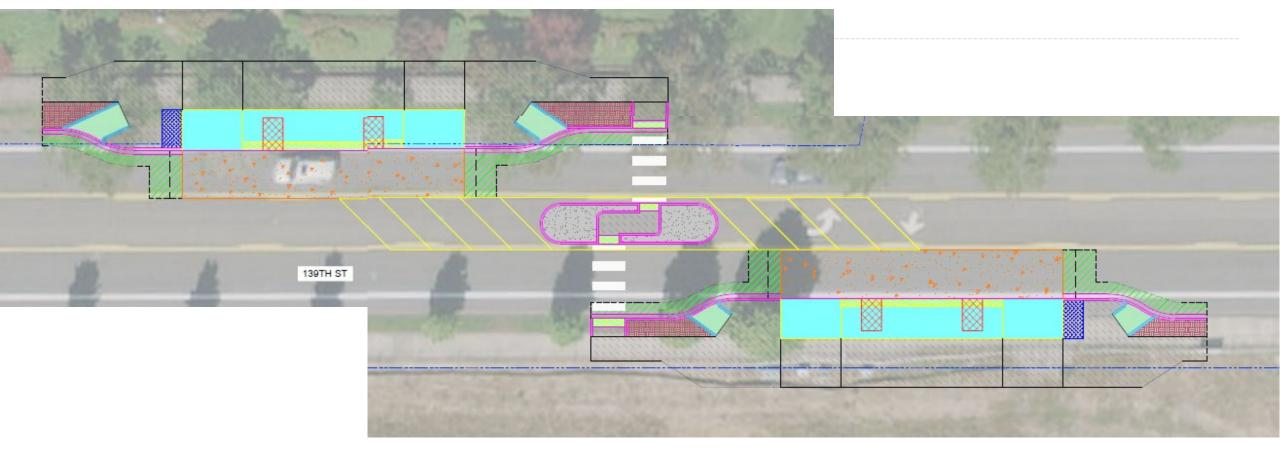


Bike Bypass, Continued



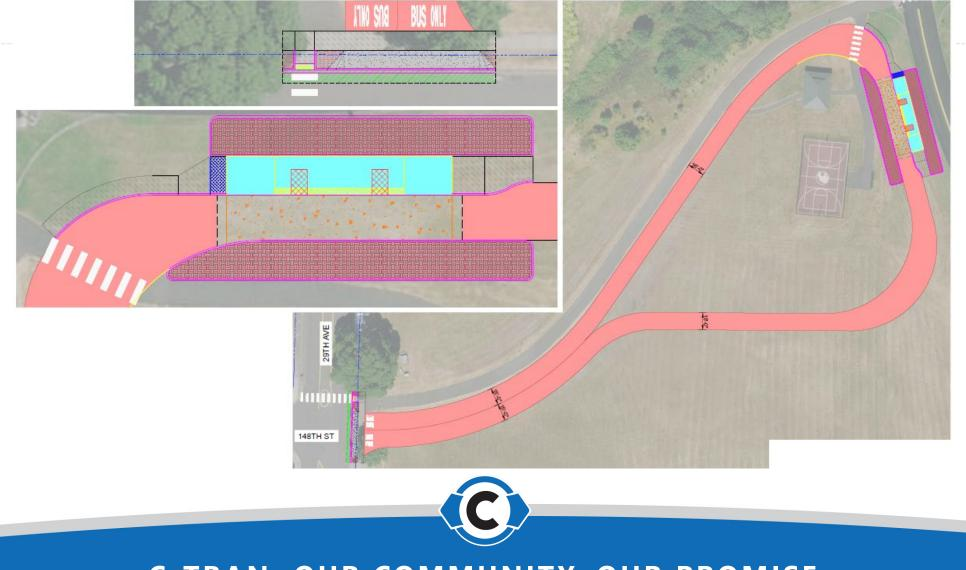


139th Street & 23rd Avenue

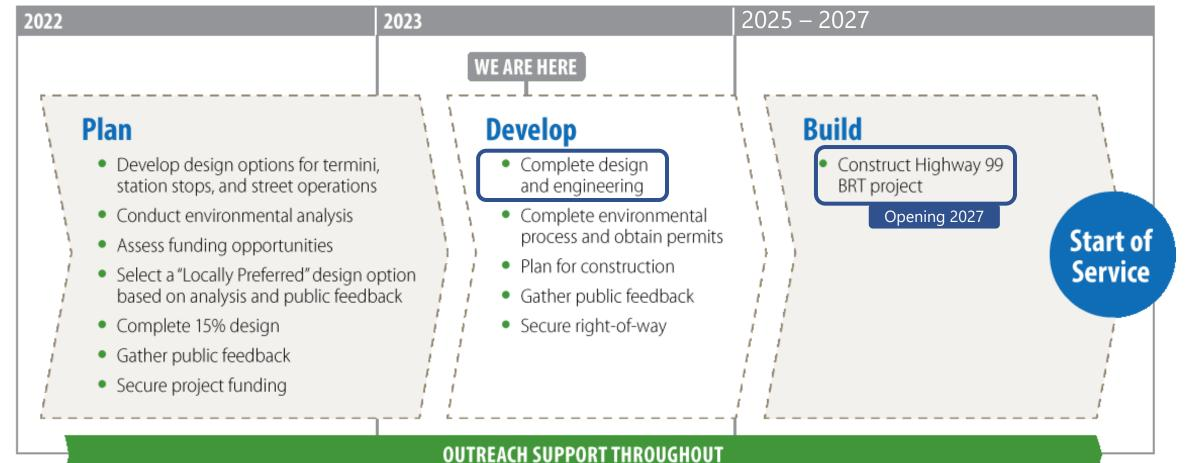




WSU Vancouver



Highway 99 BRT Timeline



MILL PLAIN Ribbon CuttingSeptember 30 atMill Plain Transit Center Grand Opening | October 1

Questions?

- Taylor Eidt, C-TRAN
 - Email: <u>Taylor.Eidt@c-tran.org</u>

www.catchthevine.com/highway99

